B&Bs NEAR WATERFALLS

The professional association of Oregon's individually operated bed and breakfast inns, aka Oregon Bed and Breakfast Guild, wants you to get to know the state like a local. Reap the benefits of the great outdoors in the safety of a small, meticulously inspected, inn. After all, less people spells less risk, and much more attention to detail.

COME. STAY. (WATER) FALL IN LOVE WITH OREGON!

Airlie Farm Monmouth

A'Tuscan Estate McMinnville

Baywood Shores Bed & Breakfast Lincoln City

Amity

Ocean View B&B Lincoln City **Bronze Antler**

Brookside Bed & Breakfast

Hood River C.H. Bailey House

Cannon Beach Hotel Cannon Beach

The Carlton Inn Carlton

C'est la Vie Inn

Bed & Breakfast Newberg Inn B & B

Newberg

Bed & Breakfast Brey House

Bed & Breakfast Joseph

Roseburg

Bed & Breakfast

Chehalem Ridge

The DreamGiver's

Youngs River Falls

2 Beaver Falls

3 Hug Point Falls

∠ Blumenthal Falls

5 Bridge Creek Falls

6 Fern Rock Falls

7 University Falls

Bridal Veil

10 Ponytail Falls

11 Elowah Falls

12 Wahclella Falls

13 Starvation Creek Falls

Historic Columbia

9 Wiesendanger Falls

Bella Collina

MOST SPECTACULAR

OREGON WATERFALLS

20 Yocum Falls

21 Pencil Falls

23 Umbrella Falls

25 Falls Creek Falls

26 BC Creek Falls

27 Wallowa Falls

29 Upton Falls

30 Niagara Falls

37 Scotts Mills Falls

33 White River Falls

34 Drift Creek Falls

35 Falls City Falls

26 Trail of Ten Falls

3/ John Day River

Rocky Creek Falls

39 Parker Creek Falls

40 Alder Creek Falls

at Silver Falls State Park

28 Munson Creek Falls

21 Pheasant Creek Falls

24 Hurricane Creek Falls

(503) 838-1500

(503) 434-9016

(541) 996-6700

(541) 272-1700

(541) 994-7123

(541) 432-0230

(541) 387-6589

(541) 315-0048

(503) 436-1392

(503) 852-7506

(541) 302-3014

(503) 538-3474

(503) 625-1476

www.breyhouse.com

www.bronzeantler.com

www.brooksidebnb.com

www.chbaileyhouse.com

www.thecarltoninn.com

www.cestlavieinn.com

www.chehalemridge.com

www.dreamgiversinn.com

22 Upper Heather Canyon Falls

www.cannonbeachhotel.com

www.airliefarminn.com

www.a-tuscanestate.com

www.baywoodshores.com

www.bellacollinabnb.com

MaMere's **Bed and Breakfast** Monmouth

Franziska Haus B&B

The Fulton House

Bed and Breakfast

Dundee

Portland

Dundee

La Bastide

Old Parkdale Inn (541) 352-5551 www.hoodriverlodging.com Prospect Historic Hotel (541) 560-3664 www.prospecthotel.com

-Motel & Dinner House R.R. Thompson House Carlton

The Setting Inn - Willamette Valley Newberg Thyme & Tide

Oceanside turtlejanes bed & breakfast Oceanside

WildSpring Guest Habitat Port Orford Willamette Valley

Bed & Breakfast Newberg The Willows **Bed & Breakfast** Newberg

Wilson Ranches Retreat B&B Fossil **Yamhill Vineyards**

Bed and Breakfast Yamhill Youngberg Hill Vineyards & Inn McMinnville

41 Green Peak Falls

42 Royal Terrace Falls

∠ Majestic Falls

45 Tamolitch Falls

46 Sahalie Falls

47 Koosah Falls

48 Steelhead Falls

△○ Sweet Creek Falls

50 Beaver Creek Falls

51 Lower Kentucky Falls

52 Upper Kentucky Falls

53 Tumalo Falls

54 Golden Falls

Umpqua River Hwy

Susan Creek Falls

Fall Creek Falls

Watson Falls

Toketee Falls

Clearwater Falls

Waterfalls:

42 Alsea Falls

www.franziskahaus.com (503) 892-5781 www.thefultonhouse.com

(503) 351-4239

(503) 852-6236

(503) 554-9528

(503) 842-5527

(503) 842-6126

(541) 332-0977

(425) 495-1181

(503) 537-4248

(541) 763-2227

(503) 662-3840

(503) 472-2727

www.youngberghill.com

56 Diamond Creek Falls

57 Salt Creek Falls

58 Benham Falls

59 Fall River Falls

60 McKay Crossing Falls

63 Rogue River Gorge Falls

64 Prospect Waterfalls:

Pearsony Falls

Prospect Falls

65 Secret Beach Falls

66 Klamath Falls

SCAN ME

Barr Creek Falls

Mill Creek Falls

61 Paulina Creek Falls

62 Elk Creek Falls

www.turtlejanes.com

www.wildspring.com

www.willamettevalleybandb.com

www.willows bedand break fast.com

www.wilsonranchesretreat.com

www.yamhillvineyardsbb.com

www.thyme-and-tide.com

www.rrthompsonhouse.com

www.thesettinginnwillamette.com

www.labastidebandb.com

WANT TO: Train for a space mission? Tread the Volcanic (503) 917-8745 Legacy Scenic Byway, where astronauts have www.mameresguesthouse.com

trained to walk on the moon! **Channel your inner explorer?** Trace the steps of Lewis and Clark along the **Historic Columbia River Highway Scenic Byway.**

them has your name on it.

Retrace the route of a pioneer? Hit the Mt Hood Scenic Byway and stay wide-eyed on Barlow Road, a segment of the Oregon Trail.

Boost your immune system? Drive the Rogue-Umpqua Scenic Byway and pull over to do a Gaze at the clear blue sky? Drive the Hells

INSTA-WORTHY DRIVES

Get in the car, take some pics, and reignite your soul. Whatever

you seek, Oregon has 29 designated Scenic Byways and one of

STAY AT:

Canyon Scenic Byway where the lofty Wallowa Mountains dominate the view along the ancestral homeland of the Nez Perce tribe. Feel as if you're on an expedition? Just beyond the Portland metro area begins the **West Cascades**

and old growth forests. Rewind your mistakes? Drive the Journey Through Time Scenic Byway. You'll see fossil beds, mining towns, and awe-inspiring Painted Hills.

Scenic Byway. This curvy route winds along rivers

Byway is the newest. The drive takes you through forests to a rugged headland and ocean-side cliffs. Surround yourself with cranberries? For a

Take the road less traveled? Trees to Seas

spectacular view of the cranberry bogs that mark this region and ocean bluffs travel the Charleston to **Bandon Tour Route** Breathe in the salty ocean air? Roll down the windows and cruise the Pacific Coast Scenic

Feel as smart as Albert Einstein? Soak is the stunning scenery along one of the many Willamette Valley Scenic Byways. After, take part in a wine tasting because studies show that wine tasting engages your brain more than complicated math.

SO. MANY. CHOICES. NOT SURE WHICH ROAD TO CHOOSE? ASK YOUR INNKEEPER FOR MORE INFORMATION AND VISIT:

www.oregontrailofwaterfalls.com

SIP&STAY GETAWAYS

Oregon's cooler climate is responsible for its signature grape - Pinot Noir, but there are more than 700 wineries, 1,000+ vineyards and 70+ varieties of grapes in all. Come stay near our vineyards and choose your favorite. American Viticultural Area, or AVA, is a specific vineyard zone



based on geology, geography and limate. Oregon has many AVA regions and sub-regions. Here are the closest to our inns.

NEAR:

AVA:

Willamette Valley: This is Oregon's biggest wine growing region and produces two-thirds of the

Yamhill-Carlton: Mineral elements in marine sedimentary soils give a down to earth quality. **Dundee Hills:** The first grapes in Willamette

Valley were planted here. **McMinnville:** This AVA hosts the International Pinot Noir Celebration.

Eola-Amity Hills: Includes more than 30 wineries and 100 vineyards which sit 250 to 700 ft above sea level. **Chehalem Mountains:** Nearly 70,000 acres of

this AVA hold 2,600 acres of grapes, grown in 170+ vineyards, and 50+ wineries. Van Duzer: This is a newly designated wine region with 6 bonded wineries and nearly 1,000

planted acres. **Southern Oregon:** Nearly 7,000 acres of grapes are divvied up between dozens of varieties, with Pinot Noir, Pinot Gris, Syrah, Tempranillo, Merlot, Cabernet Franc, Cabernet Sauvignon, and Riesling among the most popular here.

Umpqua Valley: This region's wine growing history dates back to the 1880s.

Rogue Valley: This is the southernmost wine growing region in Oregon.

Columbia Gorge: This AVA straddles Northern Oregon and Southern Washington. And is separated by the Columbia River. Gewurztraminer, Pinot Gris, Pinot Noir, Syrah, Cabernet Sauvignon, Riesling, and Chardonnay are the most common varieties.

> ASK YOUR INNKEEPER ABOUT UPCOMING WINERY EVENTS AND VISIT:

> > www.oregontrailofwaterfalls.com

ASK YOUR INNKEEPER FOR MORE OREGON FILM LOCATIONS AND VISIT: www.oregontrailofwaterfalls.com

highlighted on campus tours.

BIKE-FRIENDLY LODGING

Oregon has the ONLY Scenic Bikeway program in the United States; it includes 17 scenic bikeways. Get ready to cycle across desert highways, pedal past geological wonders, and marvel at

Listed below are the bikeways closest to our B&Bs. Ask your innkeeper for insider details. And see all the trails at: www.oregontrailofwaterfalls.com

BIKEWAYS:



SIAY AI:

Covered Bridges: This family-friendly 36-mile loop leads to several covered bridges, including Chambers Bridge, a historic railroad bridge; Cottage Grove, a historic downtown district; and a bike/walk-only path along the north side of Dorena Lake.

Painted Hills: For days of jaw-dropping landscape and jam-packed adventure, nothing beats the geologic splendor, fossil beds, and many varied routes on this 161-mile loop (loop and out and back Tualatin Valley: Bike past vineyards, dairy farms,

and more as you take in the views of the Tualatin

River on this moderate 51-mile course that's very popular with foodies. Wild Rivers Coast: Nestled in the fishing hamlet of Port Orford, the oldest town on the Oregon Coast, this moderate, 61-mile, route lets you finish your

trek in a day or break it up into several out-and-back

Willamette Valley: Make your own history by cycling the first official Scenic Bikeway in the United States! This 134-mile, one-way, course takes you past vineyards and through quaint towns as you trace the Willamette River.

PSST... WANT TO SEE OREGON BY BIKE FROM TOP TO BOTTOM?

Take the 669-mile Oregon Timber Trail through the Cascade mountain range!

If you'd rather bike along the coast, pedal 370-miles along sweeping vistas on the Oregon Coast Bike

real-life movie locations to scout around here.

MOVIE SPOTS:

While Wild has story lines in California,

from the film's famous boot drop.

Minnesota, and Oregon, all but seven of the

movie's scenes were filmed in Oregon. Wander

Mount Hood and you might just spot the location

The Goonies was largely filmed in Astoria, with

scenic shots from other coastal towns, like

Cannon Beach. See Haystack Rock from the flick

or climb your way to the cliff where the Goonies

Parts of **Stand By Me** were filmed in Brownsville,

which stood in for the fictional town of Castle

Rock. The town has several plaques to mark movie

locations and holds a yearly festival in the film's

The Academy Award-winning One Flew Over the

Cuckoo's Nest was filmed almost entirely at the

Oregon State Hospital in Salem and included

active participation of patients and staff. Now

known as the Oregon State Hospital Museum of

Mental Health, several old rooms have been

National Lampoon's Animal House, one of the

most successful comedies of all time, was filmed at

the University of Oregon in Eugene in 1977.

About 20-miles south, Cottage Grove, closed down

Main Street for three days to film the homecoming

parade scene. Today, the movie is part of the

university's culture and film locations are

WANT TO MAKE A CAMED APPEARANCE

AT A LOCAL MOVIE SPOT?

preserved and turned into a museum.

pull up on their bikes at Ecola State Park!

MUST-SEE MOVIE SPOTS

Move over Hollywood, movie buffs will find plenty of spots to



STAY AT:

PULL UP A SEAT!



CART PODS Hawthorne Asylum 1080 SE Madison St

20+ food carts, large fire pit and plenty of sangria.

Killingsworth Station 1331 N. Killingsworth St

The pod is anchored by German pub Prost!

International offerings abound from Salvadorian and Oaxacan carts, to latkes, pierogis, and Southern offerings. The Lot @ John's Marketplace 3560 SE Powell Blvd

Smartly situated next to John's Marketplace, one of Portland's largest bottle shops, this food cart pod has everything from slow-cooked BBQ to fried chicken sandwiches and mini cakes Piknik Park Food Cart Pod 1122 SE Tacoma St

Comfort foods, Moroccan cuisine, and Nepalese foods are just some of the many tasty options. There's a craft beer garden too!

Portland Mercado 7238 SE Foster Rd Mexican, Peruvian, Colombian, and más, this is a must-stop for all who love Latin American cuisine. Grocery store and coffee shop included.

Prost! Marketplace 4237 N Mississippi Ave Set on the trendy and walkable North Mississippi Avenue, food selection here ranges from vegan bowls to Korean-style tacos.

>SAVOR INDIGENOUS FOODS

Head to the Native American-owned **Brigham Fish Market** for freshly caught Columbia River salmon as well as hot chowder, fish 'n' chips, and much more. The Brigham sisters are members of the Confederated Tribes of the Umatilla Indian Reservation, and come from a fishing family. Get your food to go or eat at a nearby picnic table overlooking the river. 681 Wa Na Pa St in Cascade Locks.

For berry interesting coffee, visit **Bison Coffeehouse**. This is Portland's only Native-owned coffee shop. It serves many homemade berry-baked goods, even coffee a la huckleberry mocha latte. 3941 NE Cully Blvd in Pop by Salmon King Fisheries, a Warm Springs-based company

owned by Tribal Members of The Confederated Tribes of Warm Springs Reservation of Oregon and The Nez Perce Tribe, that harvests and processes its own salmon and meats. You may also place an order online. 3240 Walsey Lane, Suite #2 in Warm Springs.

YUM! FIND MORE INFO ON LOCAL FOOD AT:

www.oregontrailofwaterfalls.com

THE OREGON TRAIL AND NATIVE HERITAGE



The Oregon Trail was a 2,170-mile, large-wheeled wagon route, from Independence, Missouri, to Oregon City, Oregon, used by hundreds of thousands of American pioneers to emigrate west in in the

The trail was filled with peril - potential accidents, ailments, steep climbs, and crossings through Indian territories – but it paved the way for the United States to expand to the west.

Contrary to popular Hollywood depictions, most Indians were tolerant, helpful even, of the pioneer wagons that drove through their lands, at least initially. Over time, relationships between the Indians and pioneers deteriorated. The passing of the Oregon Donation Land Act encouraged settlement into the area in 1850. Slowly relations improved. Today Interstate 84 passes through towns originally established to serve those using the Oregon Trail. There are currently nine federally recognized tribes in the state: Burns Paiute of Harney County; Confederated Tribes of Coos, Lower Umpqua and Siuslaw Indians; Confederated Tribes of Grand Ronde; Confederated Tribes of Siletz; Confederated Tribes of Umatilla Reservation; Confederated Tribes of Warm Springs; Cow Creek Band of Umpqua Indians; Coquille Indian Tribe; and Klamath Tribes.

To learn more about the native heritage of the land, check out: Tamástslikt Cultural Institute, on the Umatilla Reservation, about

15-minutes from Pendleton, is the only tribal-run museum that highlights the history and culture of Native Americans along the Oregon Trail. While there, visit the Crow's Shadow Institute of the **Arts** – the only fine-print studio on a reservation.

The National Historic Oregon Trail Interpretive Center where the outdoor wagon encampment, trails and access to the historic ruts are open daily. Located five miles east of Baker City, on Hwy 86, Exit 302 from I-84, 125 miles NW of Boise, 95 miles SE of Pendleton.

The Museum at Warm Springs houses a large collection of North American Indian artifacts. 2189 US-26 in Warm Springs. Chachalu Museum and Cultural Center tells the story of the

Confederated Tribes of Grand Ronde that persisted despite challenges. 9615 Grand Ronde Road in Grand Ronde. The Confederated Tribes of Grand Ronde Center for Native American

Art at the **Portland Art Museum** has a Native American art collection with 3,500 prehistoric and historic objects created by some 200 cultural groups from North America. 1219 SW Park Avenue in

THE OREGON TRAIL-THE GAME

This iconic computer game from the '70s taught kids about the $\,$ life of a 19th century pioneer on the Oregon Trail. Do you remember playing the role of wagon leader? VISIT:

TO PLAY IT AGAIN!

DISCOVER PORTLAND'S FAMOUS FOOD

in Southern Oregon. This region grows more than 70 varieties of grapes! Great Oaks Food Trail: Once the nation's largest hop-producing county, you can still see hops growing on this self-guided culinary

9 FOOD TRAILS + LOOPS THAT

Rouge Valley Food Trail: A self-guided

adventure to farms, artisans and restaurants

SERVE LOCAL FARE WITH

SCENERY ON EVERY SIDE.

EAT YOUR HEART OUT

North Coast Food Trail: 80 stops to savor the coastal bounty, including breweries, wineries, farmer's markets, and bakeries.

bagels and a total of 43 stops to tempt your **Great Umpqua Food Trail:** Forty-five stops

breweries, u-pick farms, and cafes. Central Coast Food Trail: This is the newest trail! It showcases locally sourced seafood, wild-foraged ingredients, farms, ranches, and

artisan experiences. **Hood River Fruit Loop:** This scenic 35-mile drive takes you through more than two dozen stands offering wines, ciders, fruits, and

Union County Farm Loop: A 55-mile loop which stretches from La Grande to Union, covers 500-acres of orchards, plus farms, and ranches. Fish for trophy-sized fish in Joseph.

of the Lewis and Clark National Historic Trail and the Oregon Trail on this 60-mile loop. You'll pass farms, kid-friendly museums, fields of lavender, and more. Marion Farm Loop: This route spans from

Donald to Jefferson and has 24 different stops, from family-owned farm markets to gardens and wineries. Yamhill Farm Loop: This is the newest loop!

SUDDENLY FEELING A LITTLE HUNGRY? ASK YOUR INNKEEPER FOR FIRST-HAND INFO ON THE DIFFERENT FOOD



HOW MANY OF THESE CAN YOU CHECK OFF WHILE YOU'RE HERE?

Put your feet in the ruts left by pioneer wagons

Climb the stairs of an Oregon lighthouse

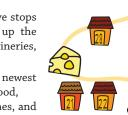
hazelnuts are grown here)

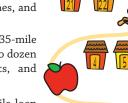
Find your new favorite wine at one of our 700


Recreate your favorite movie scene at a local

Count the whales along the Pacific Ocean

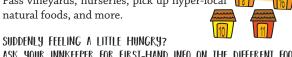
Dig for fossils along the hills





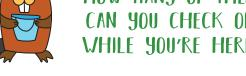














Pedal along one of Oregon's 17 Scenic Bikeways

Experience the joy of staying at a local bed and

Buy something you gotta have – tax free!

Drive one of the beautiful byways







Sample your way through one of the nine

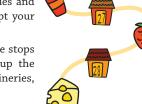


K

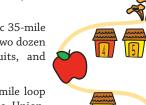
STAY AT:

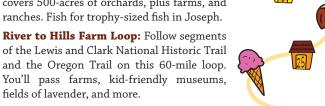


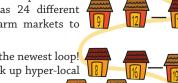


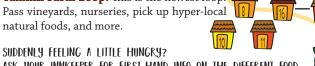


















Oregon Food Trails

Munch on some Oregon hazelnuts (99% of US

Feel the mist of an Oregon waterfall on your face

River Highway Waterfalls **Multnomah Falls Horsetail Falls Latourell Falls** Wahkenna Falls

15 Ecola Falls 16 Willamette Falls

17 Ramona Falls 18 Tamanawas Falls

19 Little Zig Zag River Falls



